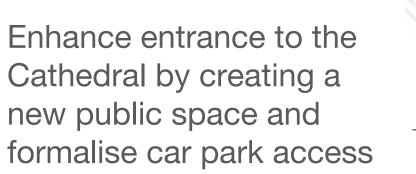
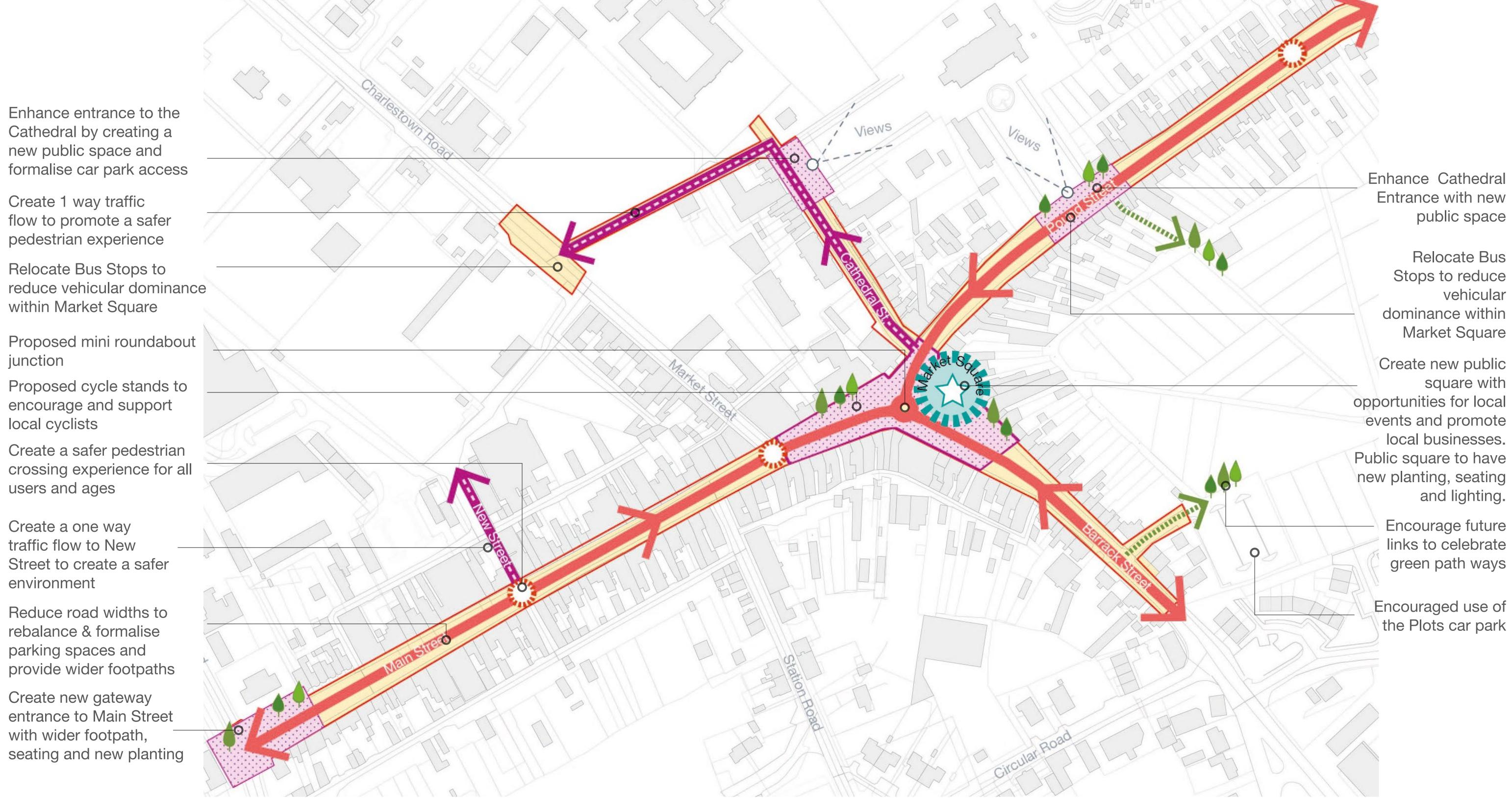
#### **BALLAGHADERREEN** STREET IMPROVEMENTS

### THE FUTURE OF BALLAGHADERREEN

Roscommon County Council intend to enhance Main Street, Pound Street, Barrack Street, and Cathedral Street (see highlighted in the map below). The Design Vision sets out to create a thriving town centre, creating safer pedestrian spaces whilst formalising and rebalancing the streets and roads around them. The design aims to follow the guiding principles set out below:



Create 1 way traffic flow to promote a safer pedestrian experience



#### Proposed Planting and Materials Diagram





1. New proposed low level planting and street trees



2. Grass Joint Paving





3. Asphalt footpath with

decorative surface dressing





6. Street Lighting



7. Tourist Information Board





4. Silver Grey Granite Paving



5. Feature Paving

8. Timber Bench 9. Cycle Stands

Roscommon County Council are looking to transform Ballaghaderreen Town Centre into a space that functions for its residents, local businesses and vistors. Part of this transformation is provding a new flexible public event space and market square.

"To enhance the streets and spaces of Ballaghaderreen by reorganisation of roads, footpaths and parking opportunities. Creating an environment that encourages people to dwell and explore, and businesses to thrive. This includes improving the access for all, cycle infrastructure, quality of materials, street furniture and adding more greenery."

Design Vision, BDP & RCC 2021



## **CONSULTATION ON PROPOSED NEW LAYOUT** FOR THE TOWN CENTRE



Scan the QR code and help shape our Town. Visit http://www.roscommoncoco.ie/!3OR6TG and leave your comments.







#### **BALLAGHADERREEN** STREET IMPROVEMENTS

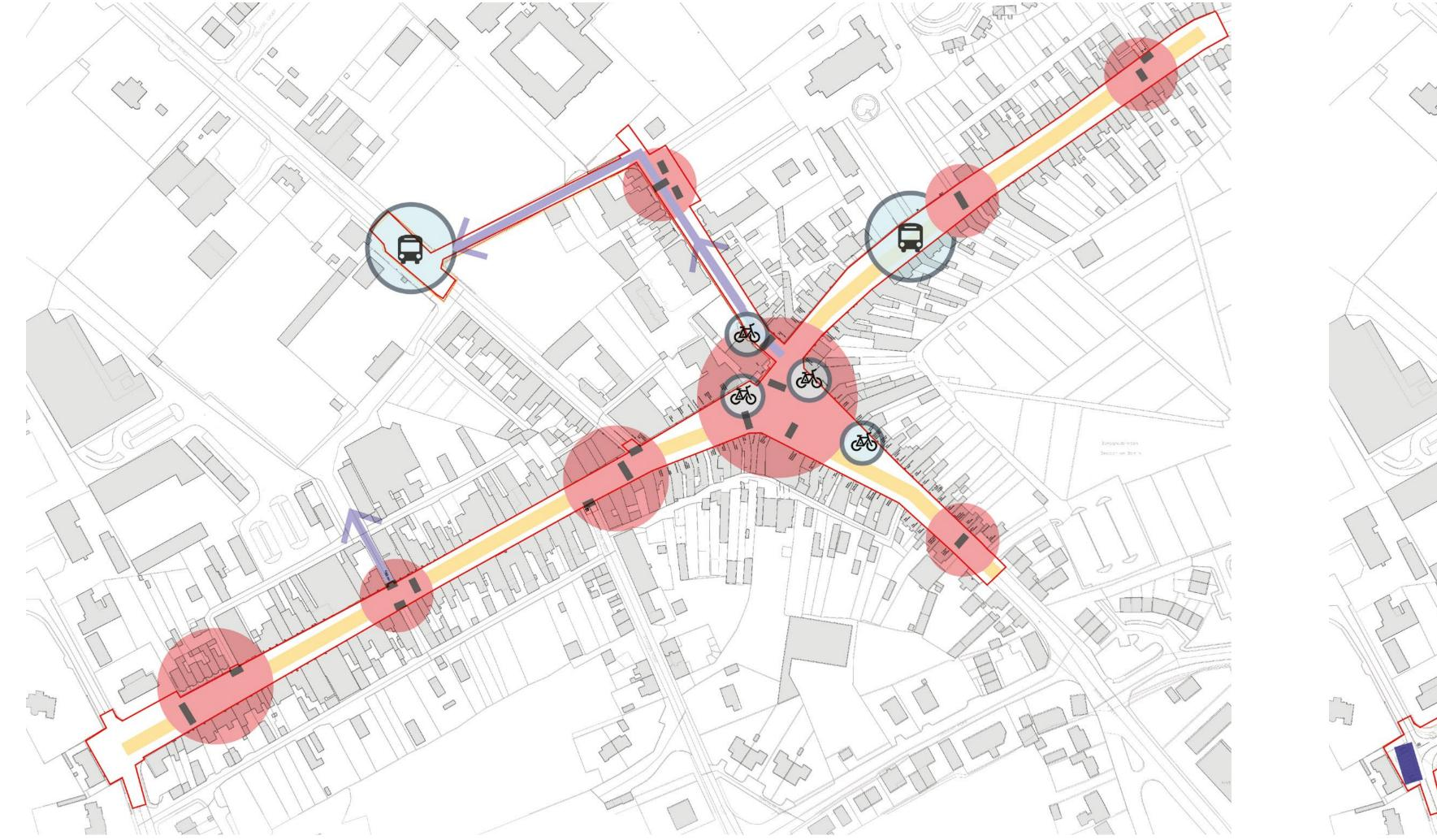
# PUBLIC REALM DESIGN PRINCIPLES

The artist imprerssion below captures ther design intention for the heart of the town. Realigned roads, integrated parking, better crossing facilities, wider footpaths, more greenery and a new flexible evnts space and market square.









Proposed One Way Road

Reduced Width Carriageway

Improved Road Junctions



Proposed Transport Diagram

Proposed Parking Diagram

Currently there is a lack of available car parking spaces in the core area due to long durations of parked cars. We are reducing the parking numbers in the core area to 45 spaces but suggest to make them all time restricted which will improve the parking availability. The displaced cars, which will be all long stay, have ample space in the Plots which is currently under used and is only a 2-3 minute walk. We will be locating loading bays and disabled bays within the core area to match existing provision.

Project Ireland

2040

Existing Parking Retained Proposed Loading Bays Formalised On-Street Parking Bays 💻 Proposed Disabled Parking Proposed 45° Parking Bays Time Restricted Parking



# CONSULTATION ON PROPOSED NEW LAYOUT FOR THE TOWN CENTRE



Scan the QR code and help shape our Town. Visit http://www.roscommoncoco.ie/!3OR6TG and leave your comments.

**4**5

Proposed Bus Stops

Crossing Locations

Proposed Cycle Stands



